

### THE SOUND REGION IN EUROPE





## THE SOUND







**IMPORTANT SAILING ROUTE** 

DANISH KINGS' PERSONAL INCOME

### COPENHAGEN

### MALMØ











### WAR BETWEEN DENMARK AND SWEDEN 1658





DANISH KING FREDERIK THE THIRD AGE 49



DUTCH PAINTERS ABRAHAM WUCHTERS AND WILHELM VAN DE VELDE (AND CLAUS MÖLNICHENS)




SWEDISH KING CARL GUSTAV THE TENTH AGE 35

# LOOSING EASTERN DENMARK IN 1658 - AND REUNIFICATION 2000

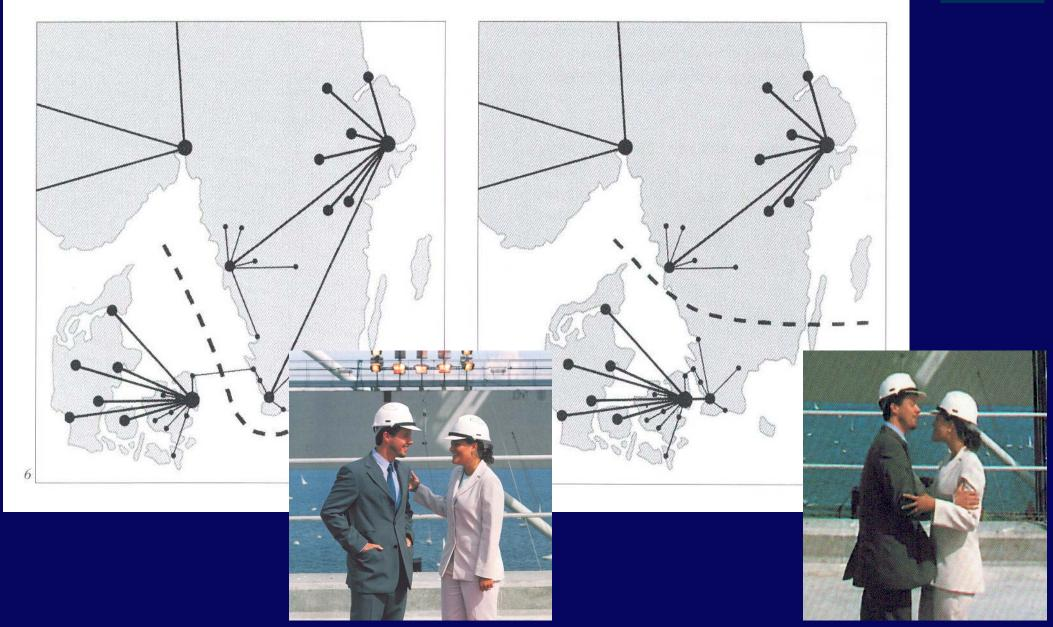






### GEO ECONOMIC CONSEQUENCES





### A BRIDGE IS JUST A BRIDGE





### THE BRIDGE IS FOR BOTH TRAINS AND CARS





4 LANE MOTORWAY ON TOP OF TWO RAILWAY TRACKS

### COPENHAGEN AIRPORT





#### THE FIXED LINK – THE SOUND BRIDGE





16 KM FIXED LINK: 8 KM BRIDGE, 4 KM ARTIFICIAL ISLAND AND 4 KM TUNNEL

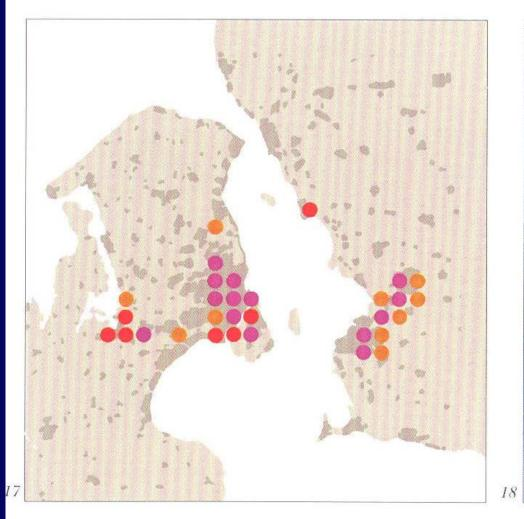
# VOLUME OF CAR TRAFFIC IN THE SOUND REGION






### ØRESUND UNIVERSITY







15 UNIVERSITIES WITH 135.000 STUDENTS AND 10.000 SCIENTISTS

### THE SOUND REGION IN 1993



CROSS-BORDER ORGANISATIONS AND NETWORKS



### MEDICON VALLEY

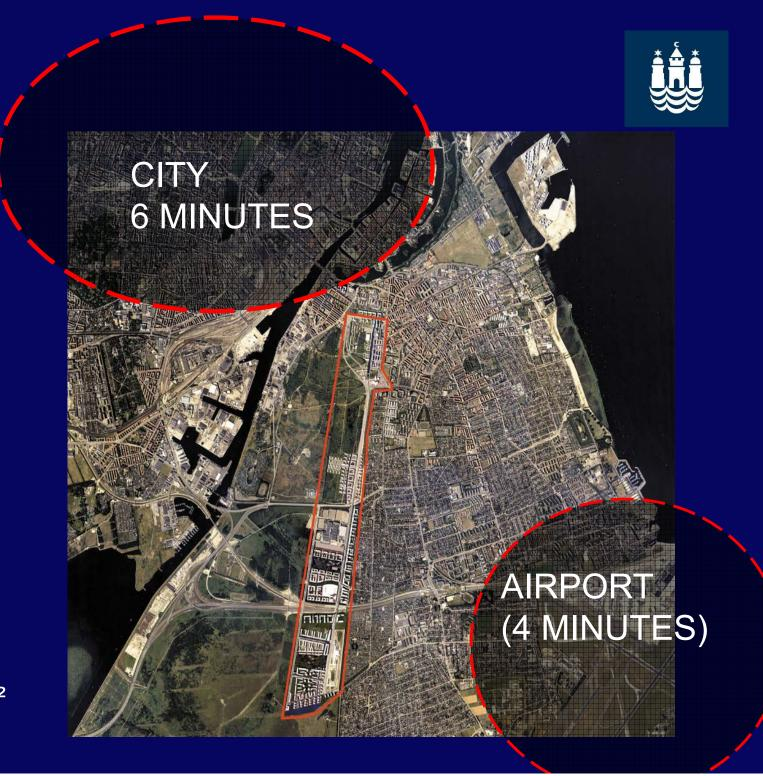




#### ØRESTAD

A NEW DISTRICT IN COPENHAGEN

5 KILOMETRES LONG 600 METRES WIDE TOTAL: 3.1 MILLION M<sup>2</sup>







### "CLOSE-TO-STATION"



70 % OF THE EMPLOYEES AT THE FERRING COMPANY HAS CHOSEN PUBLIC TRANSPORT

## THE NEW METRO GIVES COPENHAGEN NEW OPPORTUNITIES FOR TOWN DEVELOPMENT CLOSE TO STATIONS

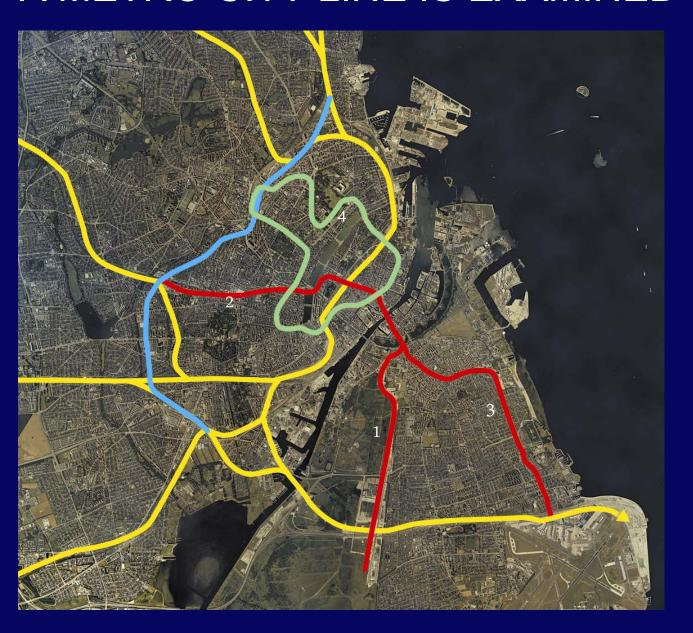




THE CITY OF
COPENHAGEN HAS
SOME OF THE MOST
SUITED "CLOSE-TOSTATION" BUILDING
SITES OF THE
METROPOLITAN AREA

### MORE METRO: A METRO CITY LINE IS EXAMINED IN 2004





YELLOW LINE: TRAINS

THE BLUE LINE (TRAIN) OPENS IN 2004 - 2006

1st STAGE OF THE METRO OPENED IN 2002

2nd STAGE IN 2003

3rd STAGE IN 2007

4th STAGE: CITY LINE 2015 (OR LATER)

# THE METRO HAS ALREADY CHANGED OUR EVERYDAY TRAFFIC BEHAVIOUR

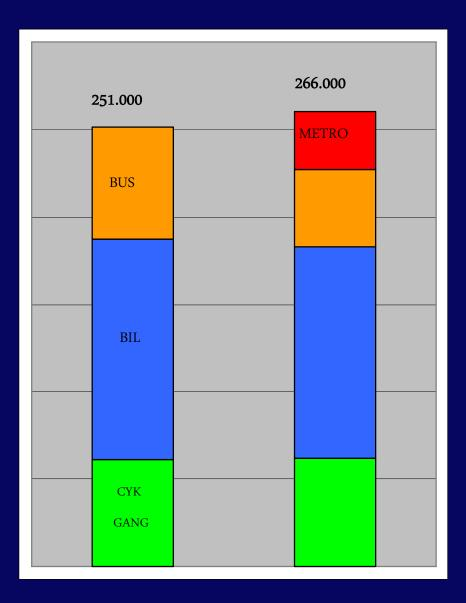



PUBLIC TRANSPORT HAS GROWN BY 20-30 % BUSSES HAS LOST 1/3 OF THE PASS.


CAR TRAFFIC REDUCED BY 3-6 %

TOTAL NUMBER OF TRIPS GREW BY 4%



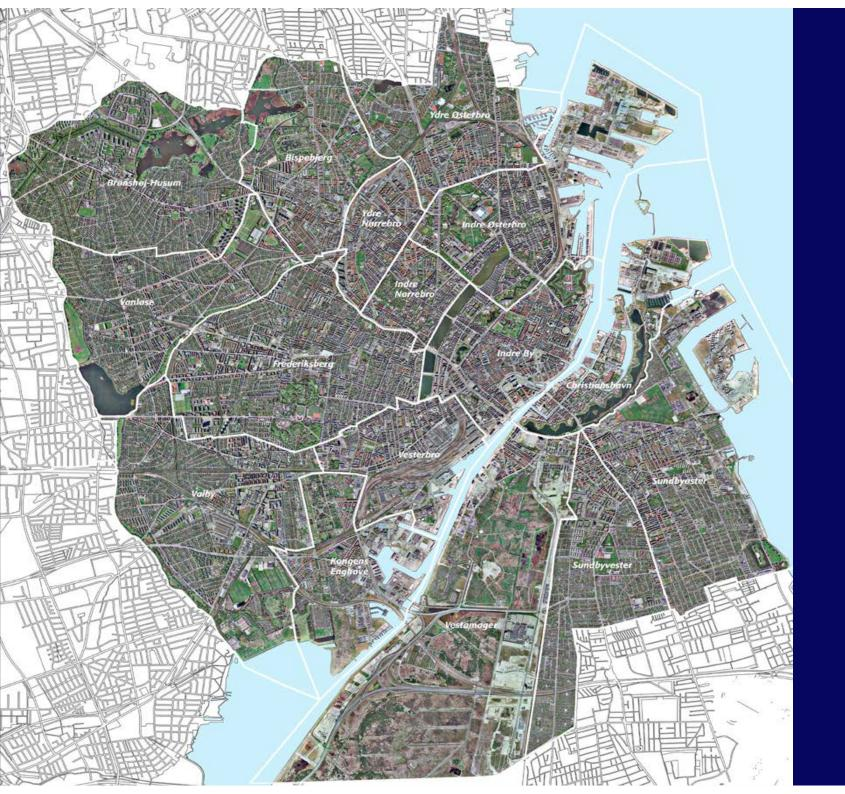















### THE DUTCH INSPIRATION!





THE NORTH HARBOUR:

ADRIAAN GEUZE AND WEST 8



THE SOUTH HARBOUR:
SJOERD SOETERS










































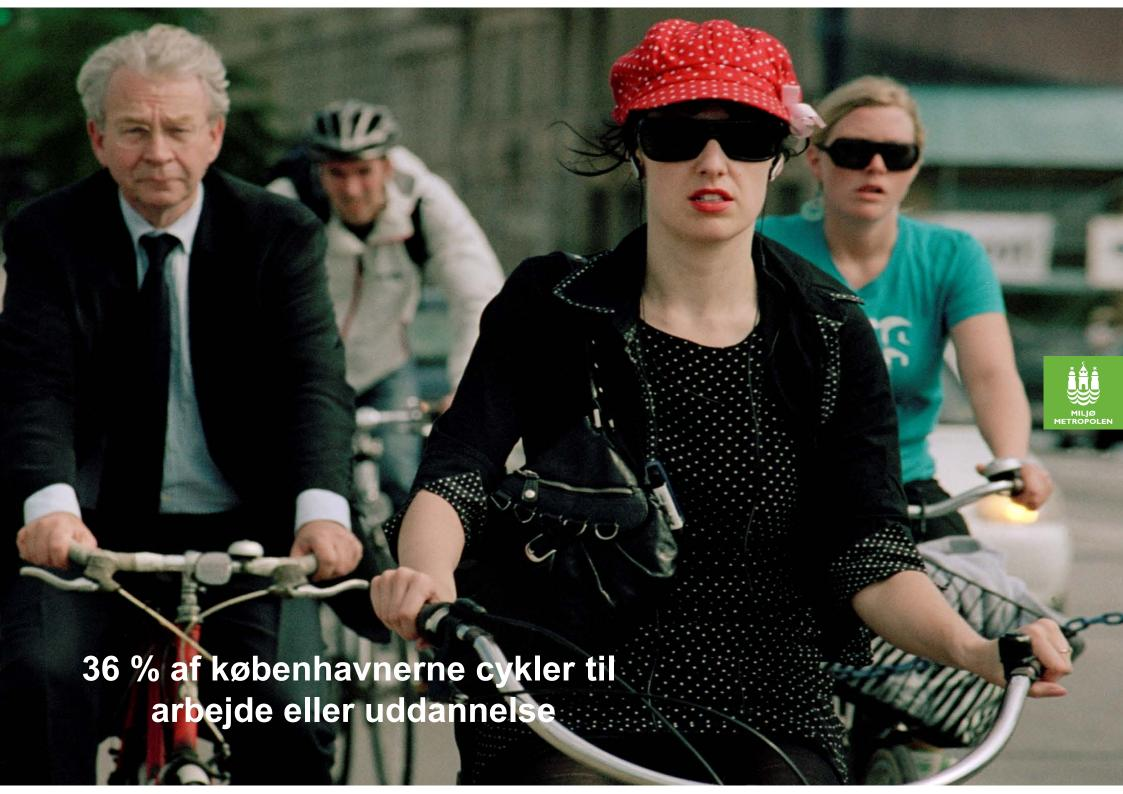
























































































Ørestad North

Sundby Station East


Ørestad City North

Ørestad City Center

## Ørestad South

Aerial photograph with the structure of the development drawn in based on the latest unified plan from 1998, projects added later, and changes incorporated in the present proposal for a plan















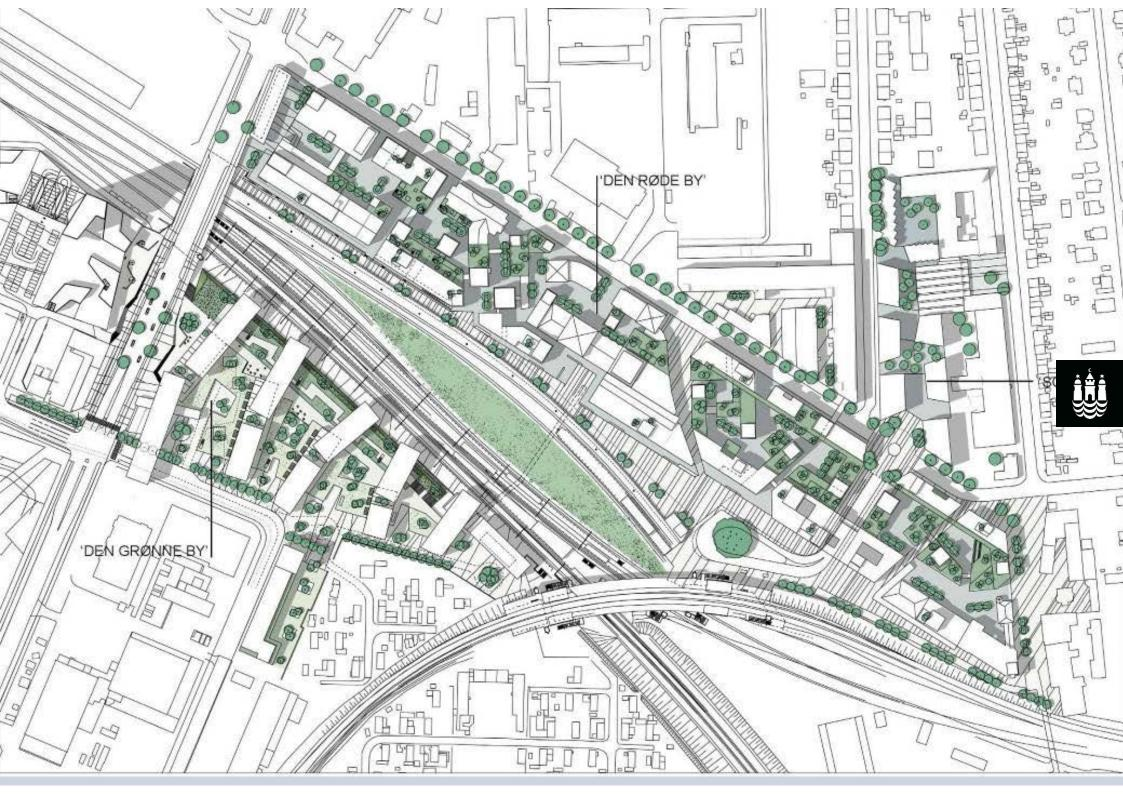






## BOLIGER I ØRESTAD CITY: 3XNIELSEN A/S













## DET MARITIME UNGDOMSHUS : PLOT A/S





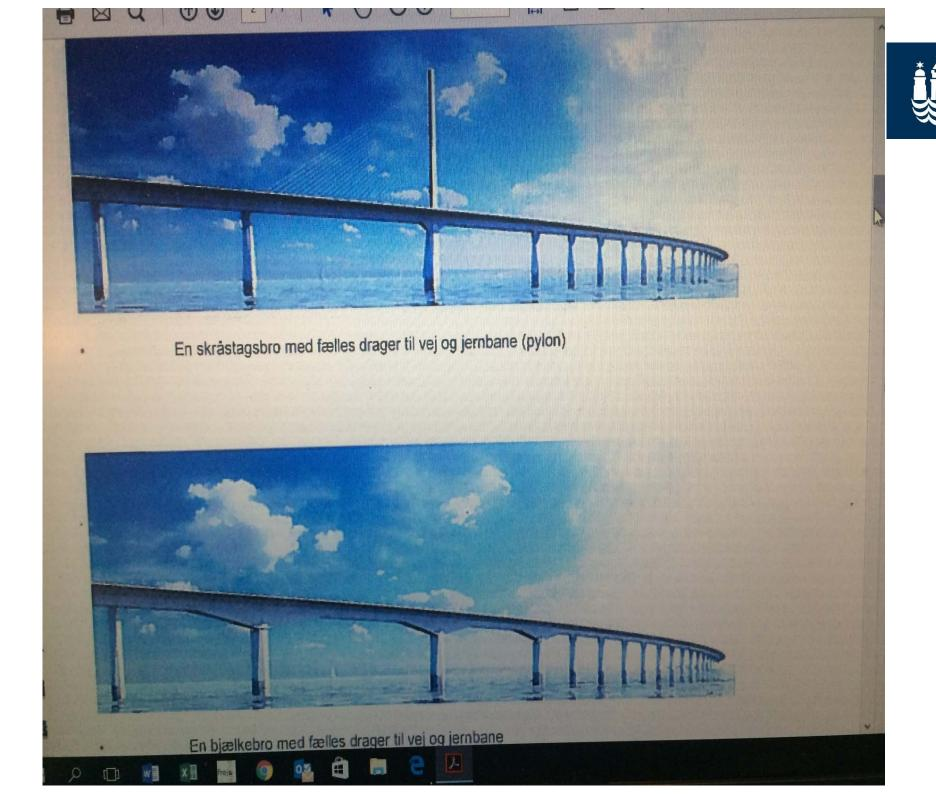
## DET MARITIME UNGDOMSHUS : PLOT A/S











nlægget af en ny Storstrømsbro til 4,2 mia. kr., som finansieres af Infrastrukturfonden.













