
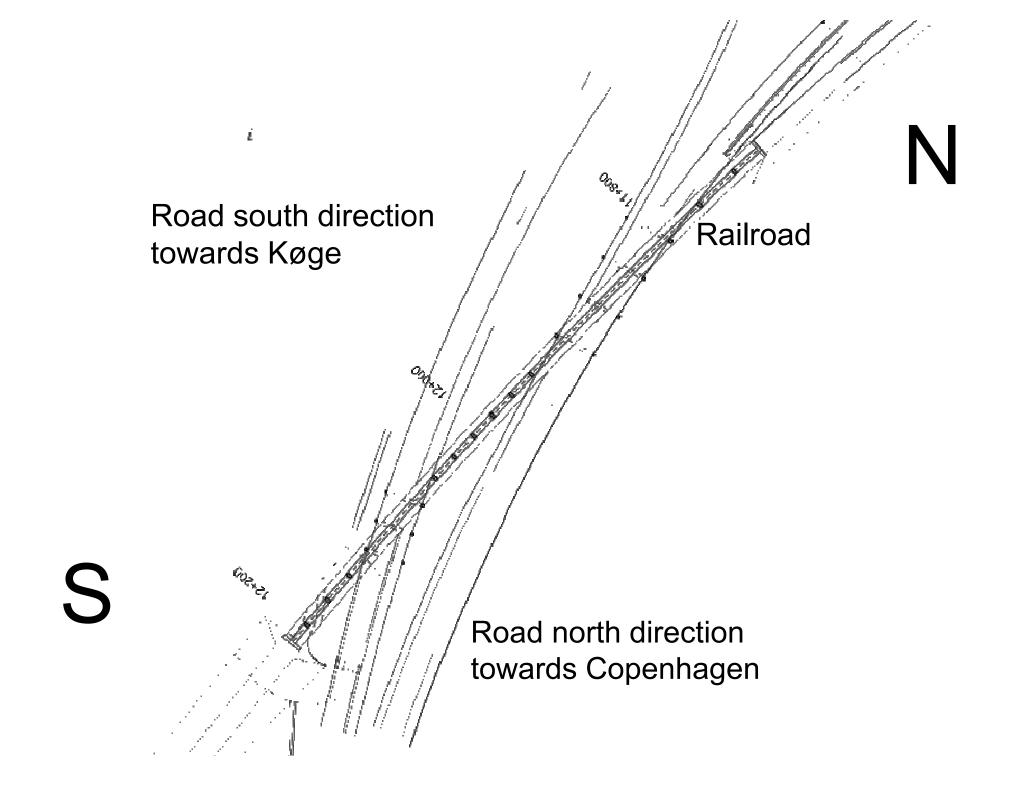


The site section



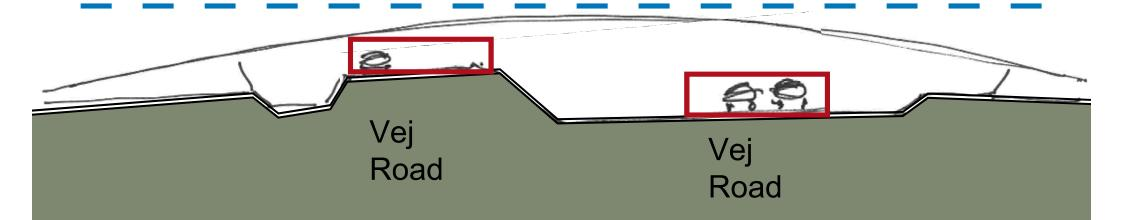




The angle between bridge and road The bridge is 512 m long 15° 20°

Fritrum motorvej Limited traffic space VVM begrænsning EIA vertical limit



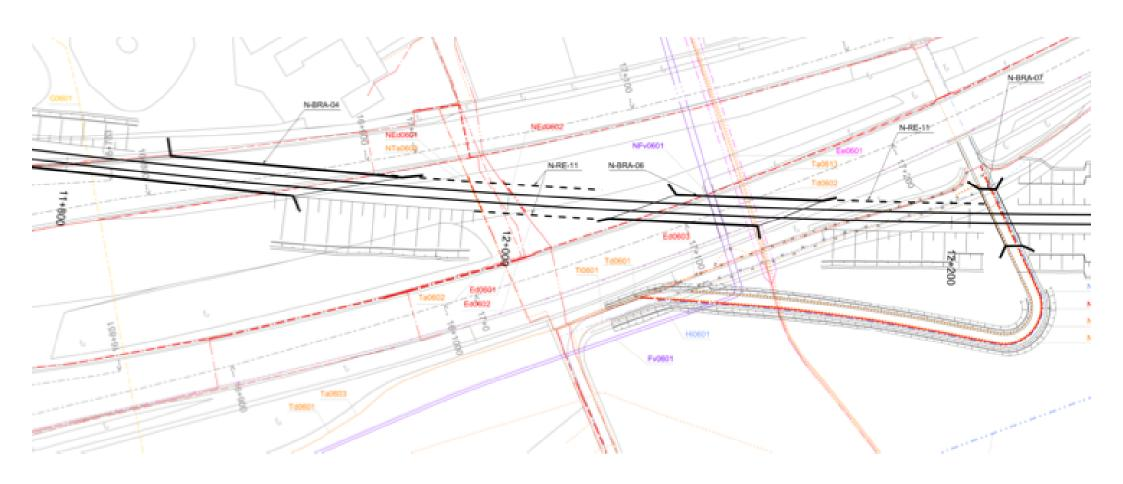


S

N

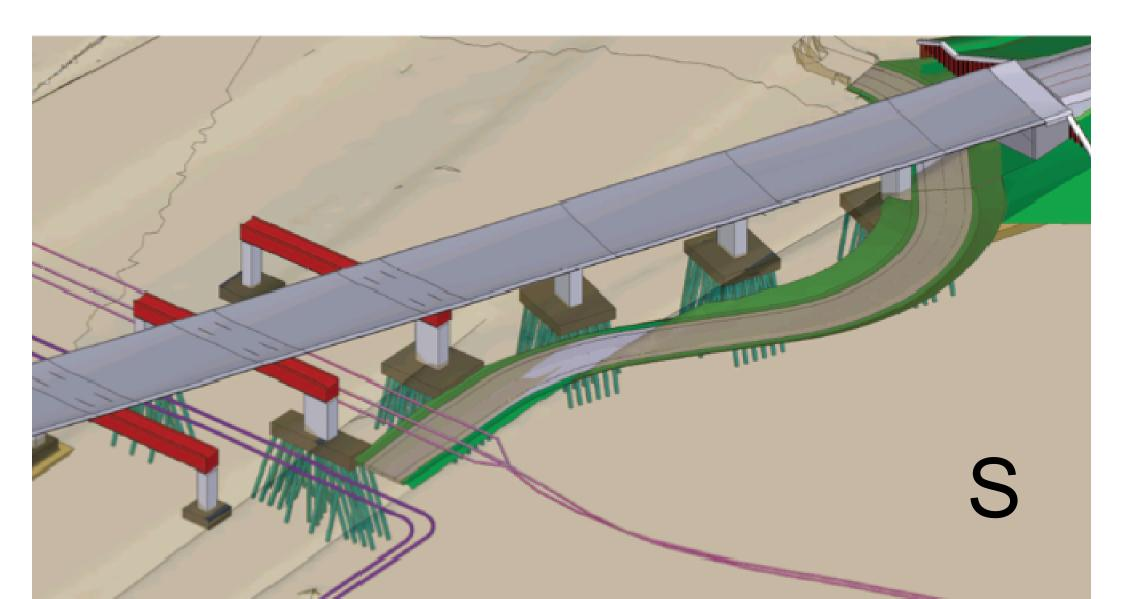
EIA: Environmental Impact Assessment

Utilities passing the construction site




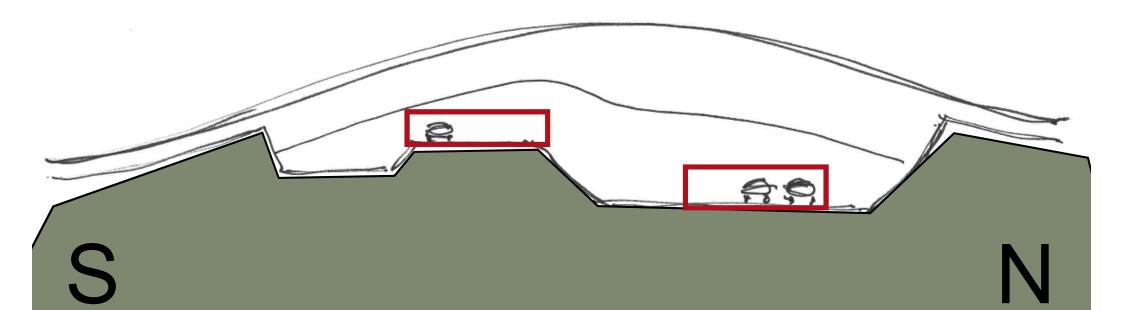
N

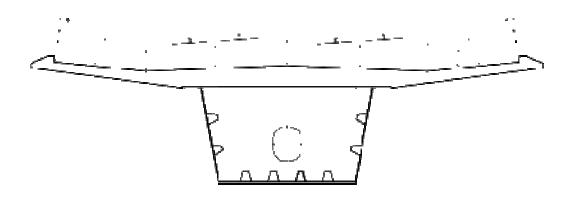
Utilities passing the construction site



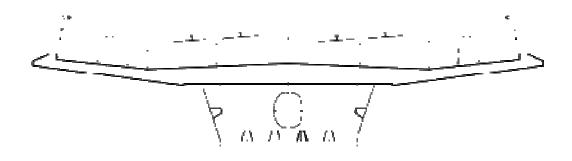




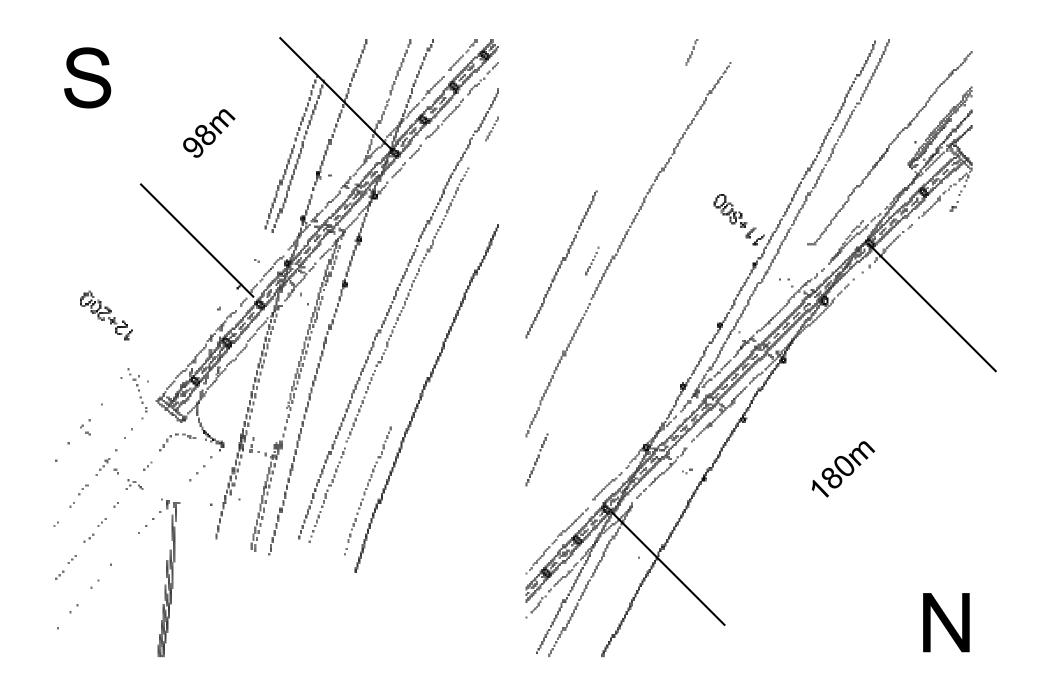


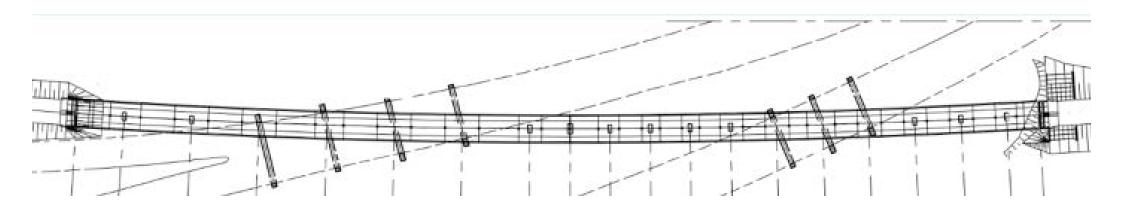


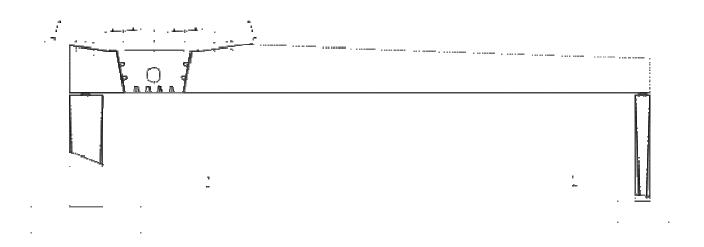
N

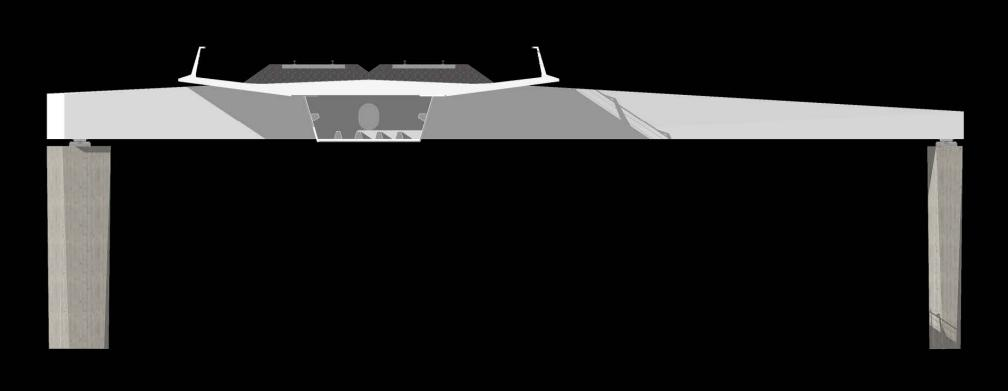


S



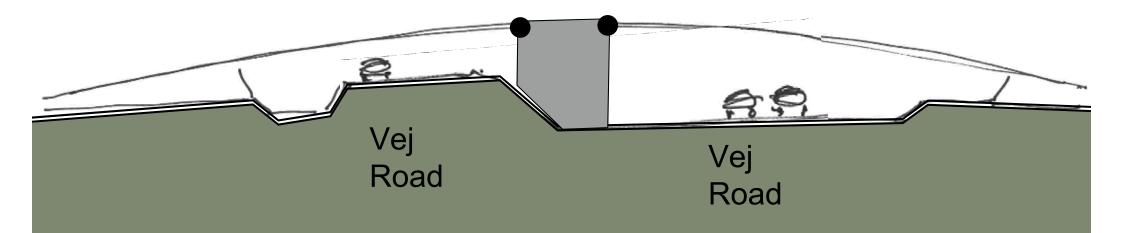








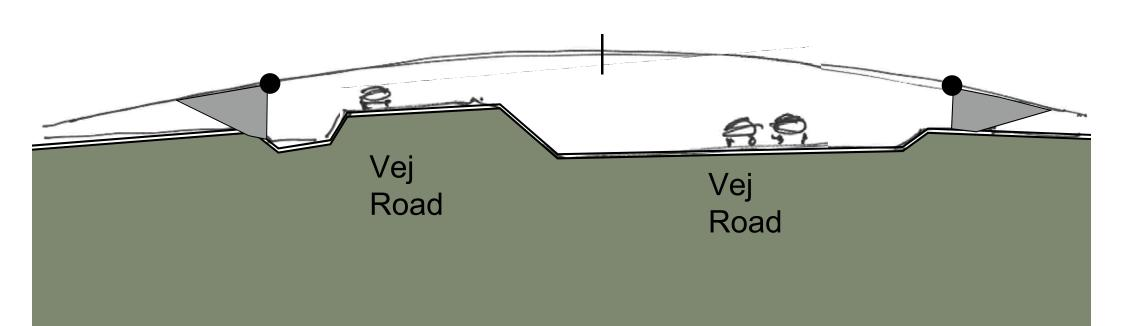
Two bridges anchor point in the middle, expansion joint at both ends



S



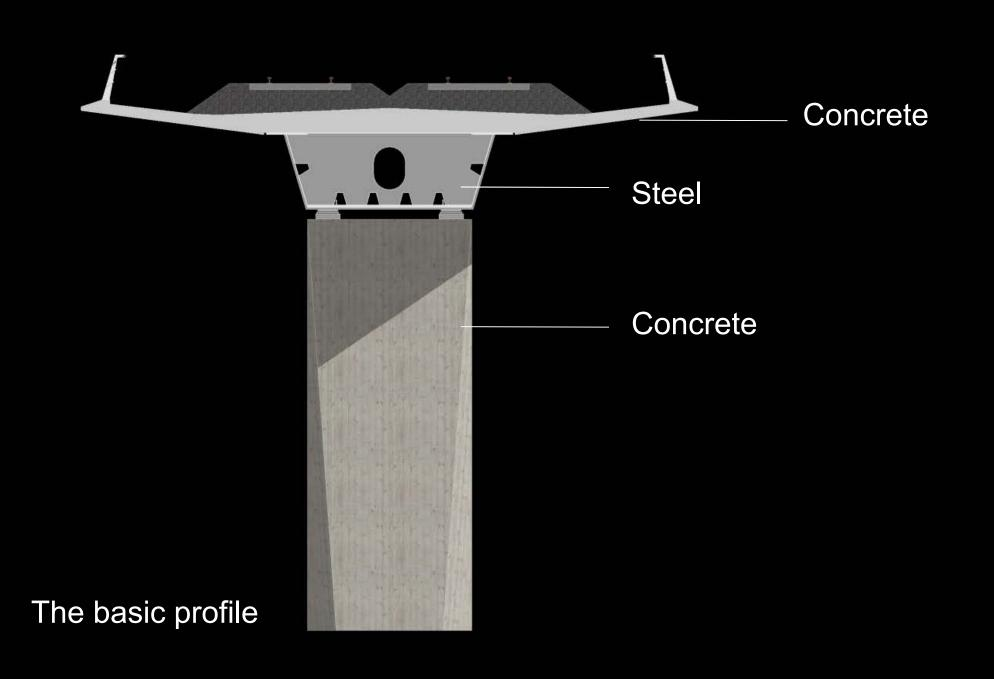
Two bridges anchor points in embankments, expansion joint in the middle



S













The details



